



A Virtual Data Product Toolkit Based on Geospatial Web Service Orchestration

Peisheng Zhao, Liping Di, Yaxing Wei Center for Spatial Information Science and System George Mason University

Geoinformatics 2006





- Introduction
- Life cycle of virtual data product
- OGC Catalog Service for Web (CSW)
- Model designer
- Virtual data service
- **BPELPower service chain engine**
- Conclusion



Introduction

- Virtual Data Product
 - Much geospatial scientific data is not obtained directly from measurements but rather derived from other data by the application of computational procedures.
 - Landslide susceptibility (slope, aspect, NDVI...)
- Geospatial Model
 - Abstract computational procedure
 - Behavior-based high level geospatial knowledge.



Introduction

- Web Service
 - "A Web service is a software system designed to support interoperable machine-to-machine interaction over a network." (<u>http://www.w3.org/TR/ws-arch/</u>)
- Web Service Orchestration
 - Assembling individual Web Services into a service chain (representing a more complicated geospatial model and process flow) to achieve desired results

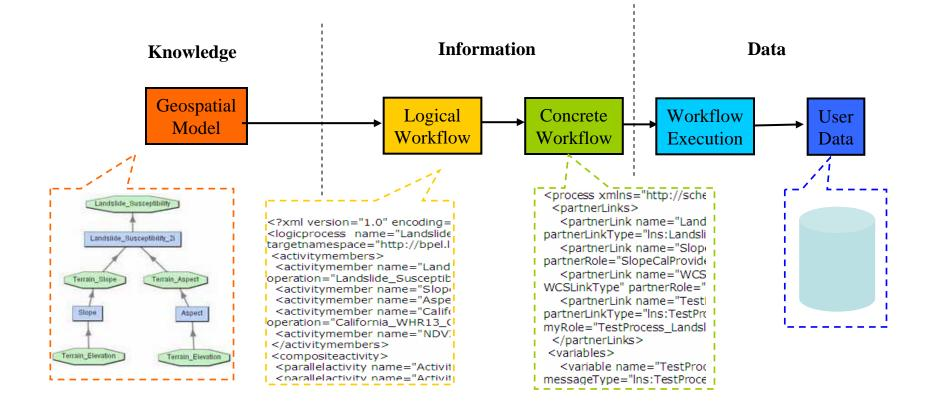


Introduction

- Toolkit
 - With geospatial knowledge
 - Design
 - Discovery
 - Retrieve
 - Chain
 - Orchestrate
 - Visualization



Life Cycle of Virtual Data Products



Geoinformatics 2006

OGC Catalog Service for Web (CSW)

• Directory Role

 Providers advertise the availability of their resources, and consumers can then query the metadata to discover and run-time access them.

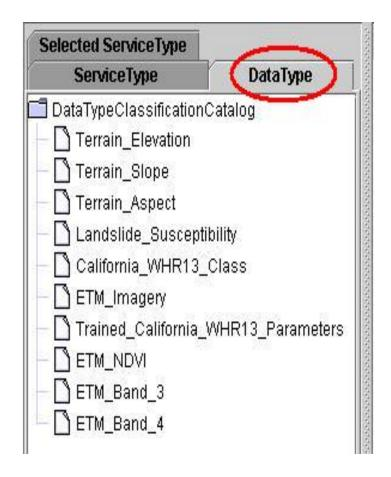
• EB/RIM Information Model

- Specifies formally how domain objects are organized, constrained and interpreted based on domain conceptual structure.
- Standard Interfaces
 - GetCababilities, describeType, getRecord...
- http://geobrain.laits.gmu.edu/csw/discovery/



• Data Type

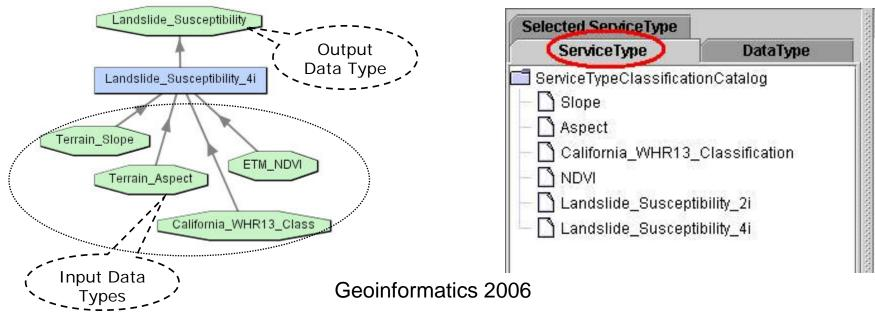
- Data type is a class of data having the same scientific meaning.
- The data type hierarchical list is chosen according to the scientific terminology of discipline domain.
- Each data registered in the catalogue is associated with some data types.





• Service Type

- Service type is a class of services having the same input data types and output data type.
- Each service registered in the catalogue is associated with a service type.



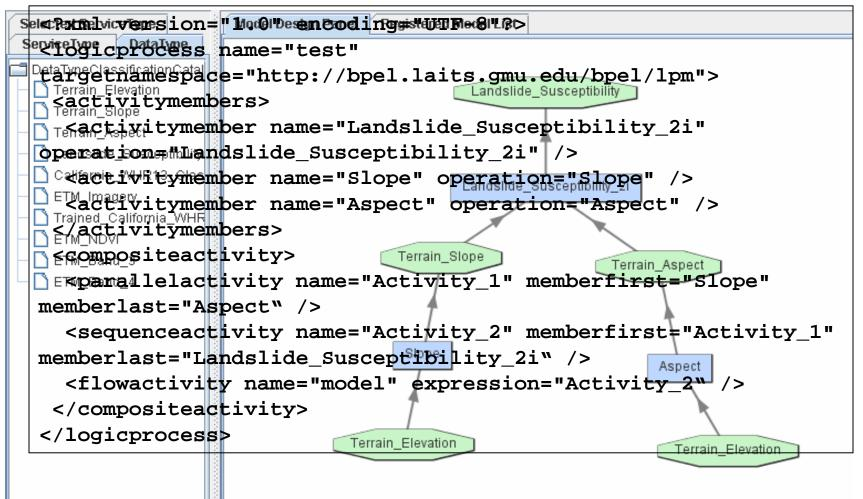


• Example

- Select "Landslide_Susceptibility" data type.
- Find a service type whose output type is "Landslide_Susceptibility".
 This is be done automatically by designer. Only the satisfied service types are listed and selectable.
- Select "Landslide_Susceptibility _2i" service type whose input data types are "Terrain_Slope" and "Terrain_Aspect". If there are more than one satisfied services, the designer allows user to view their metadata to assist selection.
- Find service types whose output data types are "Terrain_Slope" and "Terrain_Aspect" as step 2. Select "Slope" and "Aspect" service type whose input data type is "Terrain_Elevation".



http://laits.gmu.edu/vdp/





Virtual Data Service

• Instantiation

- Input: logical workflow
- Output: BPEL process
- Service discovery
 - Find a service instance for each service type in logical workflow
- Data service add-in
 - Find the most appropriate existing data (at the bottom of geospatial model) and add the relevant data services automatically, such as Web Coverage Service, Web Coordinate Transformation Service.
- BPEL4WS (Business Process Execution Language for Web Service)
 - A language for the formal specification of business processes and business interaction protocols. By doing so, it extends the Web Services interaction model and enables it to support business transactions.



Virtual Data Service

• Standard interfaces

- OGC Web Coverage Service

• getCoverage

http://laits.gmu.edu:8099/AWCSPortal/AWCSPortal?serv ice=AWCSPortal&request=getCoverage&version=1.0. 0&coverage=VIRTUAL:landslide2i&crs=EPSG:4326& bbox=-122.2656,37.5993,-122.0013,37.8778&format=HDF-EOS&width=100&height=100&resx=1000&resy=100 0&axisname=NewAxis&axisvalue=Decarl&submit=su bmit



BPELPower – Service Chain Engine

- Based on the mainstream standards
 - BPEL, WSDL, WSIF, Xalan, Xerces, UDDI, AXIS, SOAP, JNDI, J2EE (servlets/EJBs/JSPs), Jetspeed (Portlets) and JMX. It runs on top of popular application servers, such as Tomcat, J2EE, JBoss, Weblogic and WebSphere.
- "Deploy it".
 - WSDL-based web services and BEPLE-based web services chain can be deployed in BPELPower, where their validations are checked.
- "Try it".
 - WSDL-based web services and BEPLE-based web services chain can be executed in BPELPower dynamically. Different invocations (e.g., HTTP POST/GET, SOAP document/rpc, etc.) are well supported.
- See detail at <u>http://geobrain.laits.gmu.edu:8098/bpel.</u>



BPEL Process Manager - BPELPower - Mozilla Firefox	
le <u>E</u> dit <u>V</u> iew <u>G</u> o <u>B</u> ookmarks <u>T</u> ools <u>H</u> elp	
🛛 • 🛶 - 🥰 🛞 🎧 🗋 http://geobrain.laits.gmu.edu:	8098/bpel 💌 📀
Web Model Designer	tion: BPEL Process Manager - B
BPELPower BPEL Process Manager WSDL Services BPEL Processes Instances LB	PL Activities
	Deployed WSDL Services
	Deployed WSDL Services
Service Name	Deployed WSDL Services Service Name
Service Name CurrencvExchangeService GMU-NGA-WCS	Deployed WSDL Services Service Name EMBLNucleotideSequenceWebService GMU-WICS
Service Name CurrencvExchangeService	Deployed WSDL Services Service Name EMBLNucleotideSequenceWebService
Service Name CurrencyExchangeService GMU-NGA-WCS Grass General CommandsService	Deployed WSDL Services Service Name EMBLNucleotideSequenceWebService GMU-WICS Grass Imagery CommandsService
Service Name CurrencvExchangeService GMU-NGA-WCS Grass General CommandsService Grass Raster3D CommandsService	Deployed WSDL Services Service Name EMBLNucleotideSequenceWebService GMU-WICS Grass Imagery CommandsService Grass Raster CommandsService
Service Name <u>CurrencyExchangeService</u> <u>GMU-NGA-WCS</u> <u>Grass General CommandsService</u> <u>Grass Raster3D CommandsService</u> <u>Grass Raster InOut CommandsService</u>	Deployed WSDL Services Service Name EMBLNucleotideSequenceWebService GMU-WICS Grass Imagery CommandsService Grass Raster CommandsService Grass Vector CommandsService
Service Name <u>CurrencvExchangeService</u> <u>GMU-NGA-WCS</u> <u>Grass General CommandsService</u> <u>Grass Raster3D CommandsService</u> <u>Grass Raster InOut CommandsService</u> <u>Grass Vector InOut CommandsService</u>	Deployed WSDL Services Service Name EMBLNucleotideSequenceWebService GMU-WICS Grass Imagery CommandsService Grass Raster CommandsService Grass Vector CommandsService GridSlopeAspectService
Service Name CurrencyExchangeService GMU-NGA-WCS Grass General CommandsService Grass Raster3D CommandsService Grass Raster InOut CommandsService Grass Vector InOut CommandsService Grass Vector InOut CommandsService	Deployed WSDL Services Service Name EMBLNucleotideSequenceWebService GMU-WICS Grass Imagery CommandsService Grass Raster CommandsService Grass Vector CommandsService GridSlopeAspectService GridWCSService Laits



Conclusion

- Life cycle of virtual geospatial product
 - Design (knowledge) → instantiation (information)
 → execution (data)
- Interoperability
 - Web Services
 - Catalog service, Virtual data service, BPELPower...
- Expansibility
 - Web Service chain
 - Easily add new services to represent more complex product.